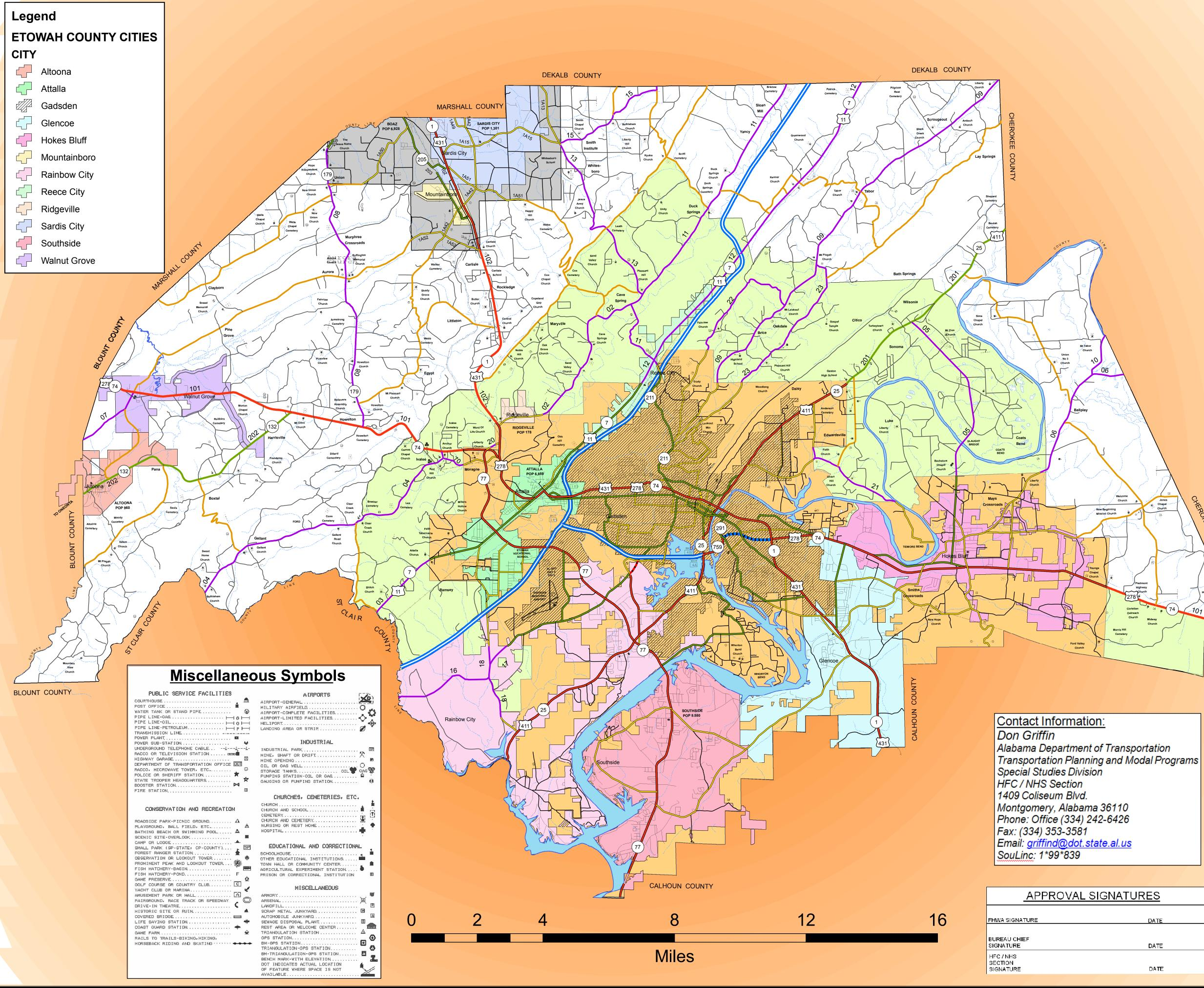
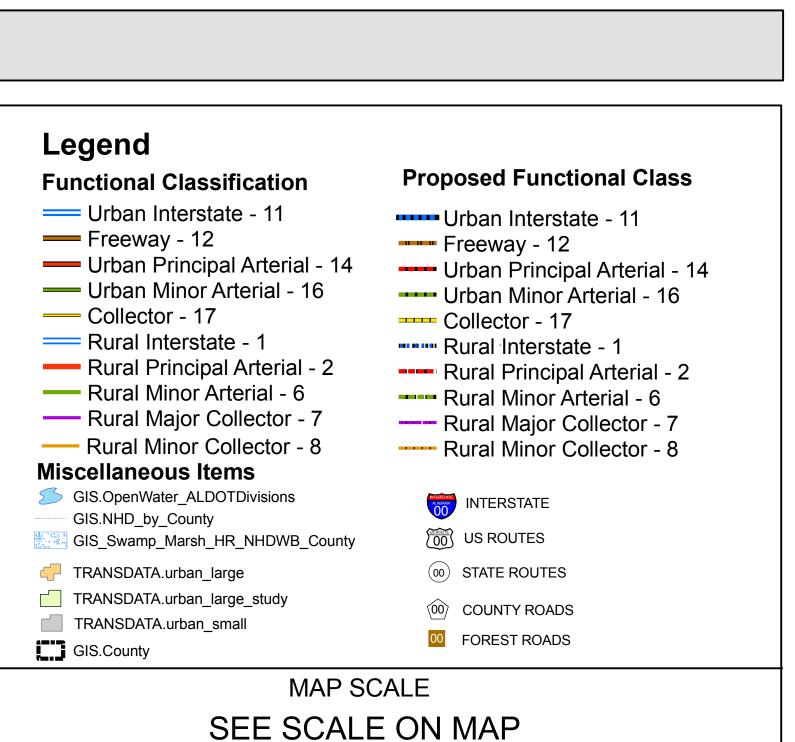
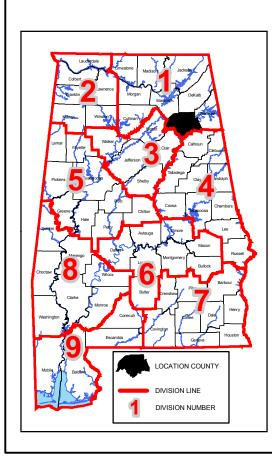
ETOWAH COUNTY HIGHWAY FUNCTIONAL CLASSIFICATION SYSTEM







NORTH

Disclaimer of Liability Due to the scale of this map neither the Alabama Department of Transportation (ALDOT) or the State of Alabama nor any employees and contractors thereof, make any warranty, expressed or implied, or assumes any legal liability, or responsibility, for the accuracy, completeness, or usefulness of any information contained on this map.



ALABAMA DEPARTMENT OF TRANSPORTATION **Highway Functional Classification Transportation Planning / Modal Programs Bureau**



FHWA APPROVAL DATE		DRAWN BY:		D.H. GRIFFIN
DATE November 3, 2009		DATE DF	RAWN:	NOVEMBER 18, 2008
NAME	DATE		COMMENTS	
D. GRIFFIN	11/2/2000		CR-24 FROM C MAJOR COLLE	R-79 TO GADSDEN U.B LOCAL TO CTOR
D. GRIFFIN	11/3/2009		CR-24 FROM OURBAN COLLE	GADSDEN U.B. TO U.S. 278 - LOCAL TO ECTOR

<u>RES</u>	
DATE	
DATE	
DATE	
DATE	