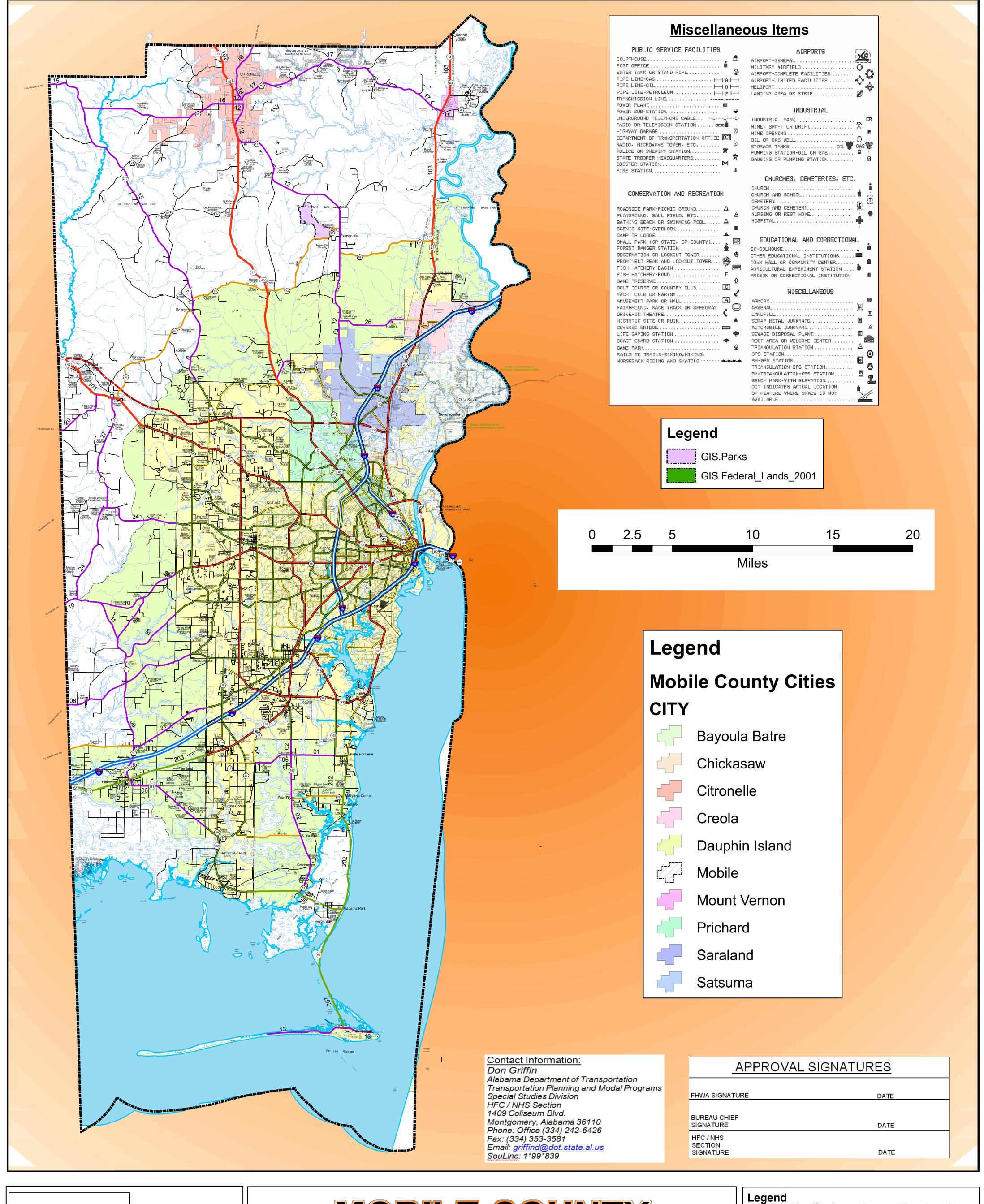
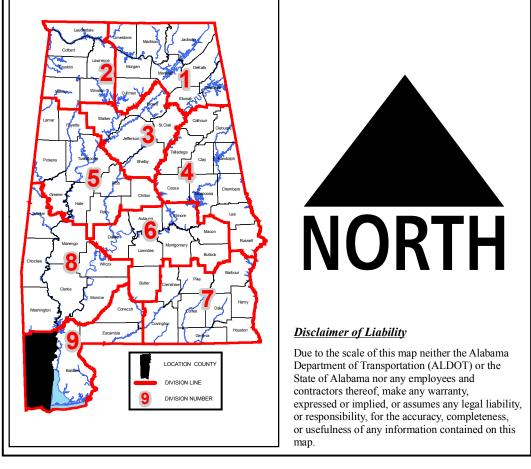
## MOBILE COUNTY HIGHWAY FUNCTIONAL CLASSIFICATION SYSTEM






## MOBILE COUNTY

ALABAMA DEPARTMENT OF TRANSPORTATION
Highway Functional Classification
Transportation Planning / Modal Programs Bureau

NAME	DATE	COMMENTS	FHWA APPROVAL DATE
			November 23, 2004
			DRAWN BY: D.H. GRIFFIN  DATE DRAWN: NOVEMBER 7, 2008



Legend Functional Classification  Urban Interstate - 11  Freeway - 12  Urban Principal Arterial - 14  Urban Minor Arterial - 16	Proposed Functional Class Urban Interstate - 11 Freeway - 12 Urban Principal Arterial - 14	
- Collector - 17 - Rural Interstate - 1 - Rural Principal Arterial - 2 - Rural Minor Arterial - 6 - Rural Major Collector - 7 - Rural Minor Collector - 8	<ul> <li>Urban Minor Arterial - 16</li> <li>Collector - 17</li> <li>Rural Interstate - 1</li> <li>Rural Principal Arterial - 2</li> <li>Rural Minor Arterial - 6</li> <li>Rural Major Collector - 7</li> <li>Rural Minor Collector - 8</li> </ul>	
Miscellaneous Items		
GIS.OpenWater_ALDOTDivisions	INTERSTATE	
GIS Swamp March HP NHDWR County	~~~	
GIS_Swamp_Marsh_HR_NHDWB_County	US ROUTES	
TRANSDATA.urban_large	STATE ROUTES	
TRANSDATA.urban large study	(00) STATE ROUTES	

SEE SCALE ON MAP

(00) COUNTY ROADS

TRANSDATA.urban\_small

GIS.County