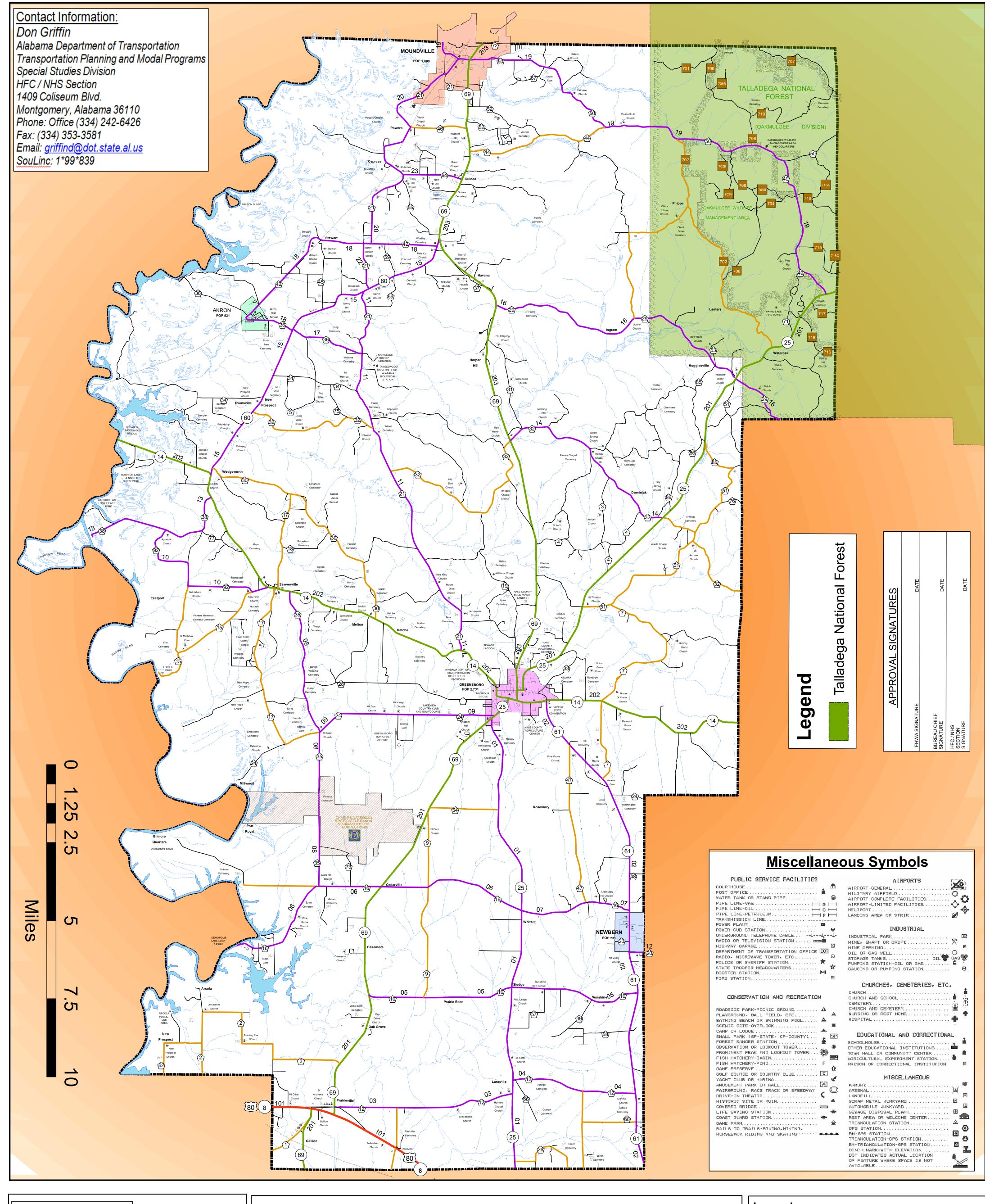
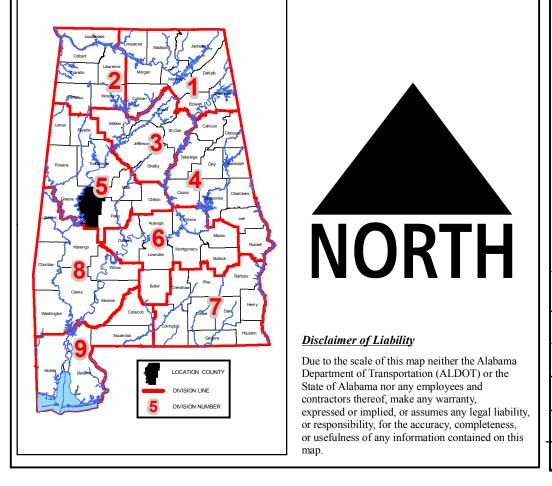
HALE COUNTY HIGHWAY FUNCTIONAL CLASSIFICATION SYSTEM






HALE COUNTY - 33

ALABAMA DEPARTMENT OF TRANSPORTATION
Highway Functional Classification
Transportation Planning / Modal Programs Bureau

NAME	DATE	COMMENTS	FHWA APPROVAL DATE
			November 23, 2004
			DRAWN BY: D.H. GRIFFIN DATE DRAWN: NOVEMBER 7, 2008



LegendFunctional Classification **Proposed Functional Class** = Urban Interstate - 11 Urban Interstate - 11Freeway - 12Urban Principal Arterial - 14 Freeway - 12 Urban Principal Arterial - 14 Urban Minor Arterial - 16 Collector - 17 -- Urban Minor Arterial - 16 Collector - 17 =Rural Interstate - 1 Rural Interstate - 1 Rural Principal Arterial - 2 Rural Principal Arterial - 2 Rural Minor Arterial - 6 --- Rural Minor Arterial - 6 Rural Major Collector - 7 - Rural Major Collector - 7 -Rural Minor Collector - 8 - Rural Minor Collector - 8 Miscellaneous Items Talladega National Forest GIS.OpenWater_ALDOTDivisions **Hale County Cities** GIS.NHD_by_County US ROUTES GIS_Swamp_Marsh_HR_NHDWB_County TRANSDATA.urban_large Greensboro TRANSDATA.urban_large_study 00 COUNTY ROADS Moundville TRANSDATA.urban_small GIS.County FOREST ROADS

MAP SCALE

SEE SCALE ON MAP