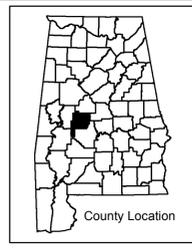
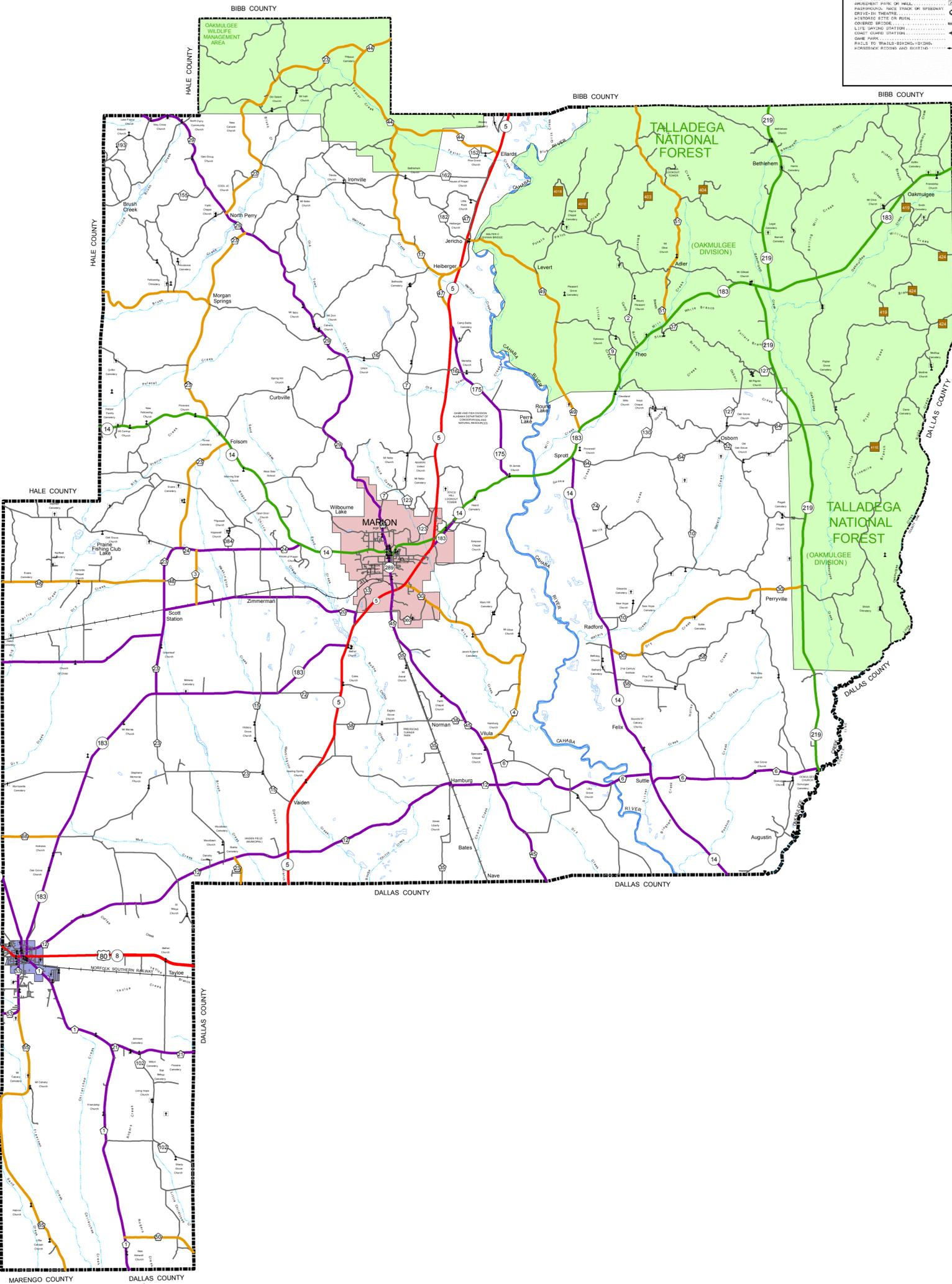


PERRY COUNTY HIGHWAY FUNCTIONAL CLASSIFICATION SYSTEM

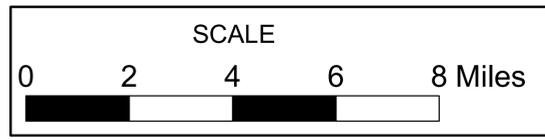


Miscellaneous Symbols

PUBLIC SERVICE FACILITIES		AIRPORTS	
CO-OPERATIVE STORE	...	GENERAL AVIATION AIRPORT	...
POST OFFICE	...	COMMERCIAL AIRPORT	...
WATER TANK OR STORAGE TANK
PIPE LINE - GAS
PIPE LINE - PETROLEUM
TRANSMISSION LINE
POOD HOUSE
POWER SUB-STATION
INDUSTRIAL TELEPHONE CABLE
RADIO OR TELEVISION STATION
RAILROAD TELEPHONE CABLE
DEPARTMENT OF TRANSPORTATION OFFICE
NATIONAL HIGHWAY TRUCK STOP, ETC.
POLICE OR SHERIFF STATION
STATE TROOPER HEADQUARTERS
POSTER STATION
PIPE STATION



APPROVED SIGNATURES	
Federal Highway Administration	DATE
BUREAU CHIEF TRANSPORTATION PLANNING/MODAL PROGRAMS	DATE



Perry County Cities	
Marion	(Pink shaded area)
Uniontown	(Blue shaded area)

PERRY COUNTY ALABAMA DEPARTMENT OF TRANSPORTATION Highway Functional Classification Transportation Planning / Modal Programs Bureau

LEGEND	
1	Interstate
2	Principal Arterial-Other Freeways and Expressways
3	Principal Arterial-Other
4	Minor Arterial
5	Major Collector
6	Minor Collector
7	Local Road
8	Proposed Road
9	OpenWater
10	Streams / Creeks
11	Swamp / Marsh
12	Large Urban Area
13	Large Urban Study Area
14	Small Urban Area
15	Parks
16	County Boundary
17	NATIONAL FOREST
18	Railroad
19	INTERSTATE
20	US ROUTES
21	STATE ROUTES
22	COUNTY ROADS
23	FOREST ROADS

REVISIONS

NAME	DATE	COMMENTS
B. Whelstone	August 11, 2014	Reclassified CR 21 from a Minor Collector to a Major Collector

Disclaimer of Liability:
Due to the scale of this map neither the Alabama Department of Transportation (ALDOT) or the State of Alabama nor any employees and contractors that make any warranty, expressed or implied, or assume any legal liability or responsibility for the accuracy, completeness, or timeliness of any information contained on this map.

FHWA APPROVAL DATE
DATE: August 25, 2014



Federal Highway Administration
Alabama Division Office

