Date

Mr. D.E. Phillips, Jr., P.E. State Local Transportation Engineer 1409 Coliseum Boulevard Montgomery, AL 36130

RE: Written Summary

Project Number Project Description

Railroad Name/DOT Crossing Number/Railroad Milepost

County

Dear Sir:

Norfolk Southern Railroad crosses Messer Airport Highway within the limits of the above referenced project. The existing railroad crossing is in fair condition and is wide enough to accommodate the proposed typical section. The proposed pavement buildup will tie into the existing pavement approximately ten (10) feet on either side of the railroad track, measured from the nearest rail. The railroad active warning devices, crossbucks and advanced warning signs are in place and in good condition. A required pedestrian railroad crossing will be installed on the east side of Messer Airport Highway. Norfolk Southern shall perform all work within the tracks and two (2) feet on either side of the railroad track measured from the nearest rail. The traffic markings and legends are inplace and will be replaced as part of this project due to the paving limits. Work performed by the State's contractor within the railroad's right of way will consist of planning, paving, striping, sidewalks and placing traffic control markings and legends. It is estimated that the required work within the railroad's right of way will take five (5) working days.

This summary of work along with the attached title sheet, project note sheet, typical section, and railroad plan view sheet is being provided for your use in acquiring the needed railroad agreement from the railroad.

Signed:	
· ·	LPA Representative
	·
Approved:	
	Region Engineer

STATE	REFERENCE PROJECT NO	FISCAL YEAR	SHEET NO	LAST SHEET NO
AL	ACAA60993-ATRP(008)	2017	1	14

Contract ID

Code No 4321-SAAME-100063411-2

ALABAMA DEPARTMENT OF TRANSPORTATION

EAST CENTRAL REGION

JEFFERSON COUNTY

PROJECT NO ACAA60993-ATRP(008)

RESURFACING AND PERMANENT STRIPE ALONG MESSER AIRPORT HWY FROM 31ST STREET NORTH TO 46TH STREET NORTH

NORFOLK SOUTHERN RAILROAD CROSSING NO: 728066P







Existing and Required Bridge

None

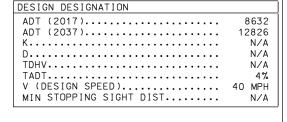
Existing and Required Bridge Culverts

None

Equations and Exceptions

None

	FEET	MILES
Total Stationing of Project Equations & Exceptions Net Length of Project Net Length of Bridges	0.00 9020.00	1.708
Net Length of Roadways		1.708



Submitted for Approval:	Su	bmitted	for	Approval:
-------------------------	----	---------	-----	-----------

CITY ENGINEER

ALABAMA DEPARTMENT OF TRANSPORTATION Submitted for Approval:

REGION ENGINEER

INNOVATIVE PROGRAMS ENGINEER

CHIEF ENGINEER

Approved:

TRANSPORTATION DIRECTOR

These plans have been prepared to conform with the Alabama Department of Transportation Standard Specifications for Highway Construction, 2012 Edition.

Note:

The Bidder's attention is directed to Subarticle 102.08(b), contained in Special Provision No. 12-0198 concerning combination bids (City Financed Projects).

PREPARED BY:



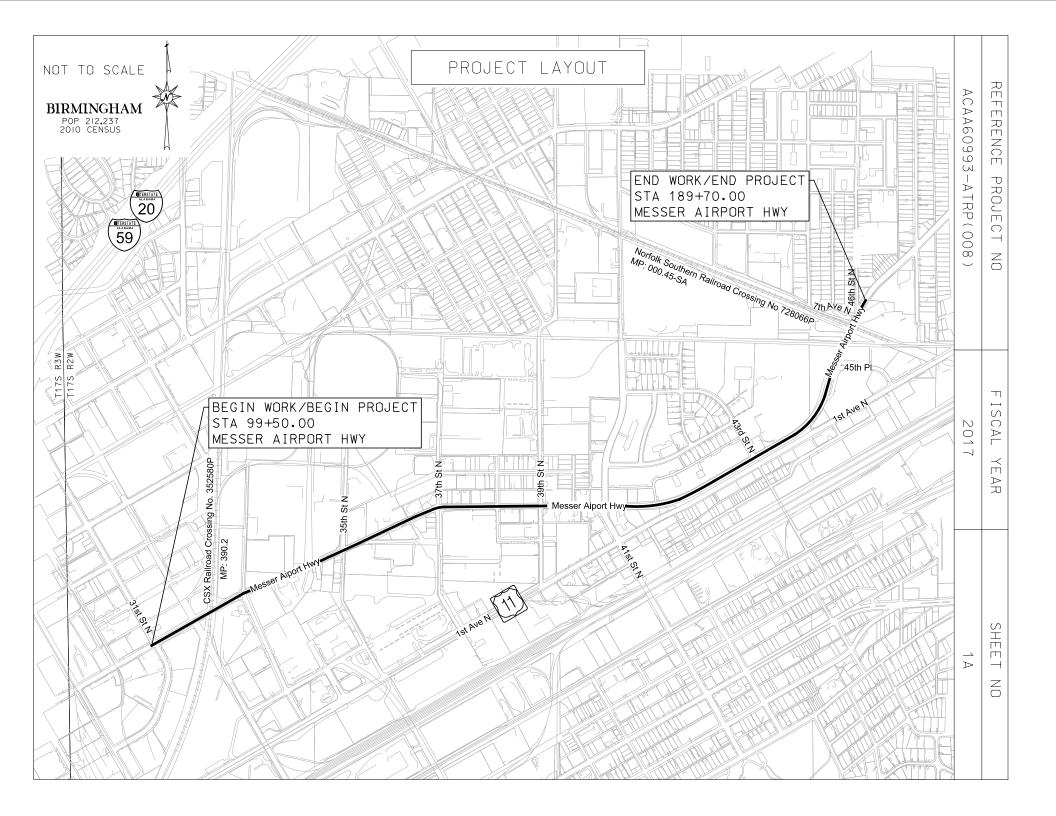


ENGINEERING DESIGN TECHNOLOGIES, INC. 215 19th Street North, Suite 201 | Birmingham, AL 35203 office (205) 942-8630 | facsimile (205) 942-8631 http://www.edtin.net

ENGINEER: ZACHARY P. ROBERTSON

NO: 24103

DATE: MAY 10, 2017



PROJECT NOTES: 200,201,203,204 206,902,903,904

TYPICAL SECTION

REF

ERENCE

PROJECT

ACAA60993

-ATRP(008

2017

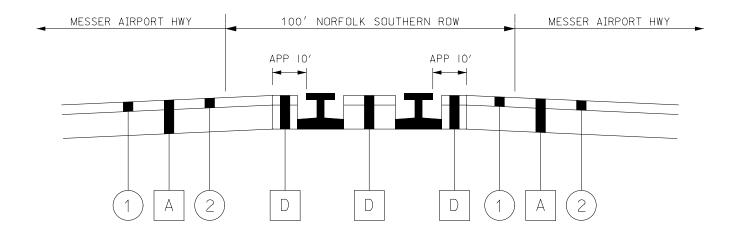
Õ

YEAR

SHEE

0

MESSER AIRPORT HIGHWAY
NORFOLK SOUTHERN RAILROAD CROSSING
CROSSING NO. 728 066P
MILEPOST NO. 000.45-SA



	LEGE	ND		
	ITEM	UNIT	DESCRIPTION	
1	408A-052	SQ YD	REQD PLANING EXISTING PAVEMENT (APPROXIMATELY 1.10" THRU 2.0" THICK) (PLANE 2.00" THICK)	
2	424A-360	TON	REQD SUPERPAVE BITUMINOUS CONCRETE WEARING SURFACE LAYER, 1/2" MAXIMUM AGGREGATE SIZE MIX, ESAL RANGE C/D (APPROXIMATELY 220 LBS/SY)	2
А			IN PLACE PAVEMENT (RETAIN AND PLANE AS REQUIRED) (APPROXIMATELY 7" THICK)	C
			IN PLACE PAVEMENT (RETAIN)	
			NOT TO SCALE	

PROJECT NOTES: 200,201,203,204, 206,902,903,904

LEGEND

TYPICAL SECTION

REF

ERENCE

PROJE

 $\neg \neg$ \circ $\tilde{\Box}$

 \geq

 \preceq AR

SHE įπi

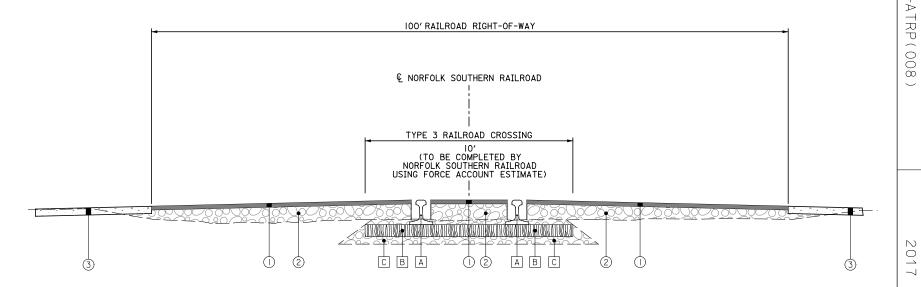
0

 \sim

ACAA60993

-ATRP(008

MESSER AIRPORT HIGHWAY PEDESTRIAN RAILROAD CROSSING NORFOLK SOUTHERN CROSSING NO. 728 066P MILEPOST NO. 000.45-SA



		110		
	ITEM	UNIT	DESCRIPTION	
1	424A-360	TON	SUPERPAVE BITUMINOUS CONCRETE WEARING SURFACE LAYER, 1/2" MAXIMUM AGGREGATE SIZE MIX, ESAL RANGE C/D (APPROXIMATELY 220 LBS/SY)	
(2)	305B-077	TON	CRUSHED AGGREGATE, SECTION 825, FOR MISCELLANEOUS USE	
3	618A-000	SQYDS	CONCRETE SIDEWALK, 4" THICK	
А			IN PLACE RAILROAD RAIL (RETAIN)	20
В			IN PLACE RAILROAD TIE (RETAIN)	
С			IN PLACE AGGREGATE (RETAIN)	
			NOT TO SCALE	

REFERENCE PROJECT NO	FISCAL YEAR	SHEET NO
ACAA60993-ATRP(008)	2017	2 G

PROJECT NOTES

800. IT SHALL BE THE CONTRACTOR'S RESPONSIBILITY TO CONTACT THE VARIOUS UTILITY OWNERS AND DETERMINE THE EXACT LOCATION OF ALL EXISTING UTILITIES ON THIS PROJECT WHETHER SHOWN ON THE PLANS OR NOT. THE LOCATION OF ANY REQUIRED GUARDRAIL, SIGNS, FOOTINGS OF ANY NATURE AND/OR ELECTRICAL/COMMUNICATIONS CONDUCTS MAY BE ADJUSTED AS DIRECTED BY THE ENGINEER TO PREVENT ANY CONFLICTS WITH THESE UTILITIES, UTILITY LINE LOCATE REQUESTS WILL BE LIMITED TO INCREMENTS NOT TO EXCEED 2000 LINEAR FEET PER WORKING DAY OPERATION. MULTIPLE LOCATE REQUESTS WILL BE REQUIRED FOR PROJECTS GREATER THAN 2000 LINEAR FEET IN LENGTH.

801. UTILITY OWNERS: ALAGASCO: 800-292-4008
ALABAMA POWER: 888-430-5787
BIRMINGHAM WATER WORKS: 205-244-4000
JEFFERSON COUNTY SEWER: 205-325-5138
ATT: 800-288-2020
BRIGHTHOUSE: 205-591-6880
CHARTER: 888-438-2427

- 900. THERE SHALL BE NO FUEL TANKS STORED ON THE RIGHT-OF-WAY. IN ADDITION, NO FUEL TRUCKS OR VEHICLES TRANSPORTING CHEMICALS, FERTILIZER, ETC., SHALL BE LEFT UNATTENDED ON THE RIGHT-OF-WAY.
- 901, NPDES PERMIT COVERAGE IS NOT REQUIRED FOR THIS PROJECT.
- 902. DUE TO THE AIR QUALITY STATUS FOR THE BIRMINGHAM URBANIZED AREA (ALL OF JEFFERSON AND SHELBY COUNTIES). THE CONTRACTOR WILL NOT BE ALLOWED TO CLOSE TRAFFIC LANES DURING THE DAYLIGHT HOURS ON OZONE ALERT DAYS (RED OR HIGHER DAYS) FROM APRIL 1ST THROUGH OCTOBER 31ST.
- 903. THE CONTRACTOR FOR THE STATE SHALL NOTIFY NORFOLK SOUTHERN RAILROAD IN WRITING A MINIMUM OF 10 DAYS BEFORE WORK IS TO BE STARTED ON THE RAILROAD'S RIGHT-OF-WAY.
- 904. ALL PERSONS WORKING ON OR OVER NORFOLK SOUTHERN'S TRACKS MUST COMPLY WITH NORFOLK SOUTHERN'S SAFETY RULES.
- 905. ALL NECESSARY TRAFFIC CONTROL DEVICES (SIGNS, CONES, FLAGGERS, ETC.) WHICH ARE REQUIRED WHEN WORK IS BEING PERFORMED BY THE RAILROAD SHALL BE FURNISHED BY THE CONTRACTOR AND PAID FOR UNDER THE APPROPRIATE ITEMS OF WORK.
- 906. NORFOLK SOUTHERN SHALL BE RESPONSIBLE FOR ALL WORK RELATED TO THE CONSTRUCTION OF THE PEDESTRIAN CROSSING ACROSS THE RAILROAD TRACKS. LIMITS OF THIS WORK SHALL BEGIN AND END 5 FEET FROM THE CENTERLINE OF THE TRACKS.
- 907. ALL WORK ON, OVER, UNDER, OR ADJACENT TO NORFOLK SOUTHERN RIGHT-OF-WAY SHALL BE DONE IN ACCORDANCE WITH THE NORFOLK SOUTHERN SPECIAL PROVISIONS FOR THE PROTECTION OF RAILWAY INTERESTS (NS SPECIAL PROVISIONS).

REFERENCE PROJECT NO	FISCAL YEAR	SHEET NO
ACAA60993-ATRP(008)	2017	2Н

PROJECT NOTES

908. "ONE CALL" SERVICES DO NOT LOCATE BURIED RAILROAD SIGNAL AND COMMUNICATIONS LINES. THE CONTRACTOR SHALL CONTACT THE RAILROAD'S REPRESENTATIVE TWO (2) DAYS IN ADVANCE OF THOSE PLACES WHERE EXCAVATION, PILE DRIVING, OR HEAVY LOADS MAY DAMAGE RAILROAD UNDERGROUND LINES ON RAILROAD PROPERTY. UPON REQUEST FROM THE CONTRACTOR OR AGENCY, RAILROAD SIGNAL FORCES WILL LOCATE AND PAINT MARK OR FLAG RAILROAD UNDERGROUND SIGNAL, COMMUNICATION, AND POWER LINES IN THE AREA TO BE DISTURBED FOR THE CONTRACTOR. THE CONTRACTOR SHALL AVOID EXCAVATION OR OTHER DISTURBANCE OF THESE LINES WHICH ARE CRITICAL TO THE SAFETY OF THE RAILROAD AND THE PUBLIC. IF DISTURBANCE OR EXCAVATION IS REQUIRED NEAR A BURIED RAILROAD SIGNAL, COMMUNICATION, OR POWER LINE, THE LINE SHALL BE POTHOLED MANUALLY WITH CAREFUL HAND EXCAVATION BY THE CONTRACTOR AND PROTECTED BY THE CONTRACTOR DURING THE COURSE OF THE DISTURBANCE UNDER THE SUPERVISION AND DIRECTION OF A RAILROAD SIGNAL REPRESENTATIVE.

909. NORFOLK SOUTHERN CORPORATION BRIDGES AND STRUCTURES DEPARTMENT

ATTN: MS. AKYIAA MORRISON, ENGINEER - PUBLIC IMPROVEMENTS

1200 PEACHTREE STREET NE

ATLANTA, GA 30309

PHONE: (404) 529-1225

EMAIL: AKYIAA.MORRISON@NSCORP.COM

